S-WALK DUNSTABLE

safer streets for all in Dunstable Town Center

Public meeting #1 | 10/4/2023

Agenda | 10/4/2023

- What is Walk Dunstable?
- Why do a walk audit?
- What we've heard so far
- Let's walk!
- Debrief & discussion

What is Walk Dunstable?

- A series of "walk audits" to study the walkability of Dunstable Town Center
- Individuals and teams observe and evaluate conditions
- Town will work with NMCOG to gather observations and identify potential improvements.
- Town can then apply for grants to funds infrastructure changes such as crosswalks, sidewalks, and intersection redesign.

Project funded by a grant from AARP and NMCOG technical assistance



Why do a walk audit in Dunstable?

- Gather input about infrastructure needs and investments needed
- Educate community about design elements that support safety for all
- Understand safety improvements that can be planned for residents age 8 to 80 (and beyond!)



Project Goals

NEW!

60al → Identify ways to enable people to "stop once" in the Town Center and get around without having to drive

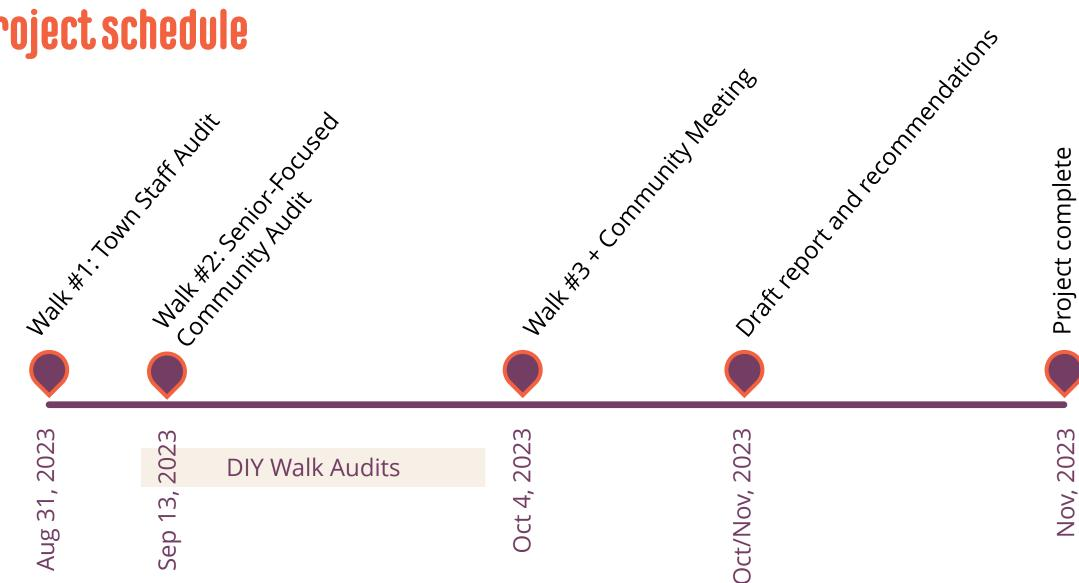
60al → Inspire development of safe streets for all users

60al → Increase exercise opportunities for people of all ages

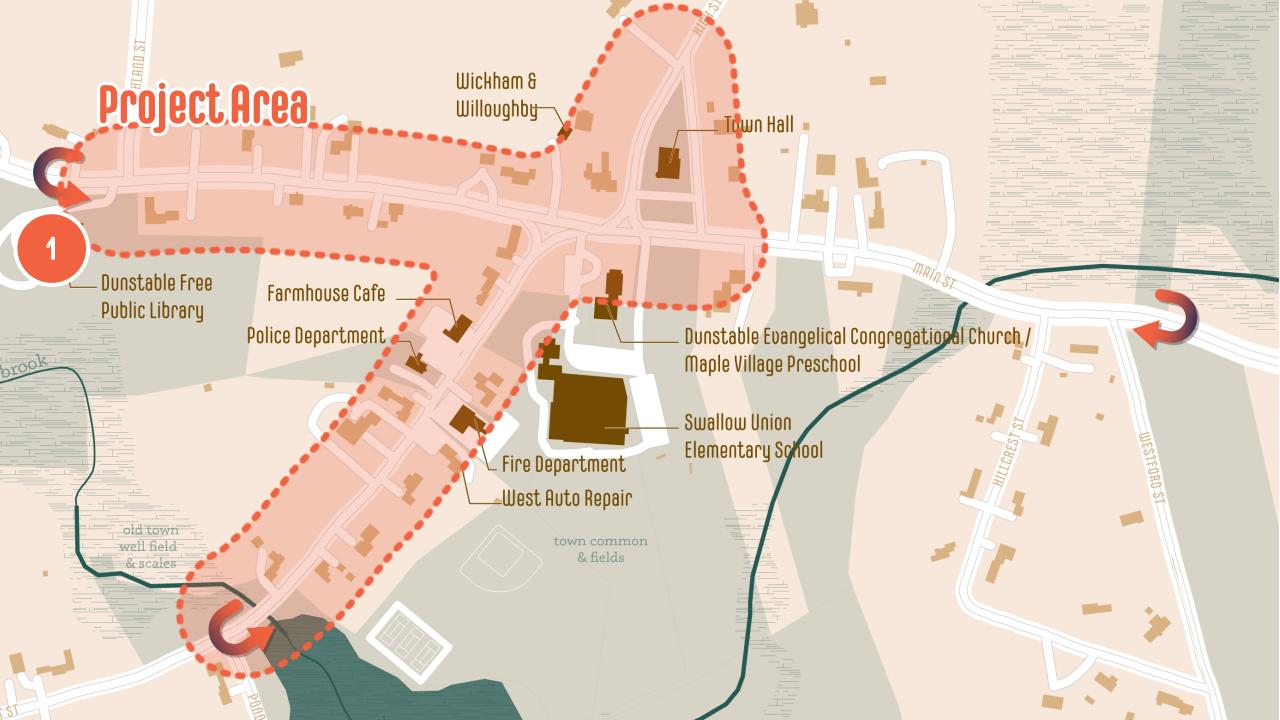
60al → Help reduce traffic congestion and pollution while increasing safety

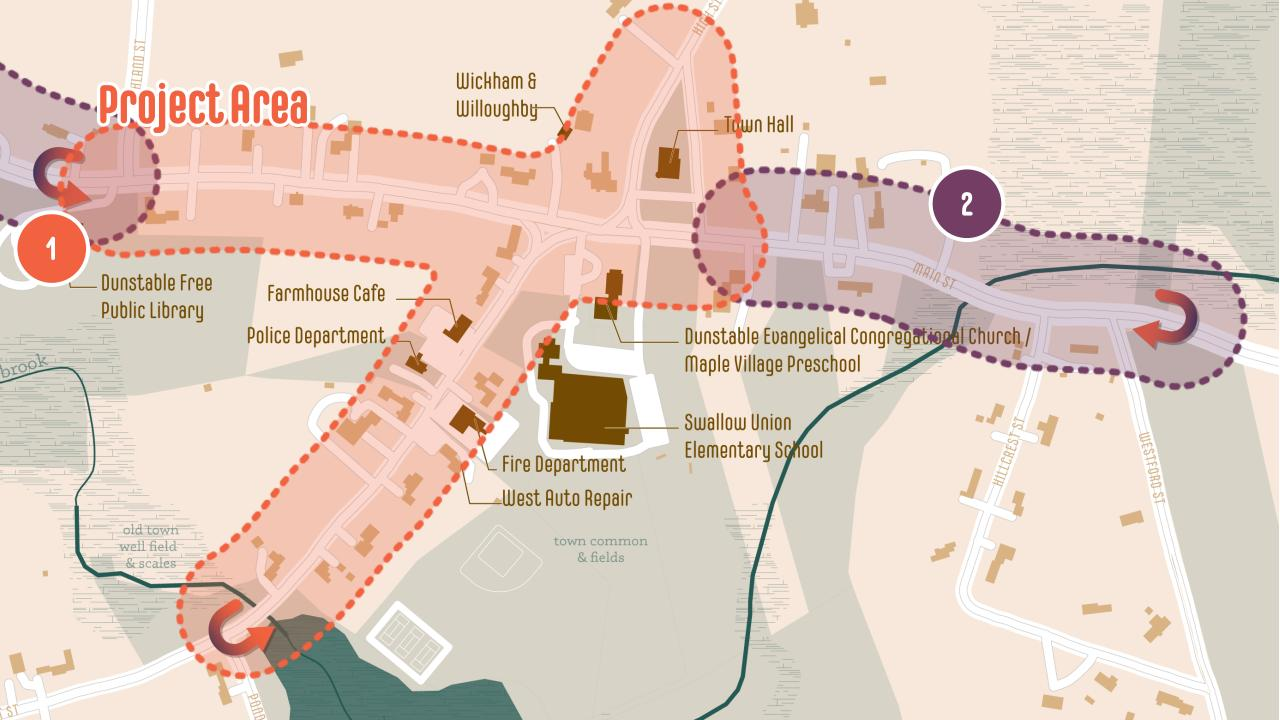
bool Create a sense of place and arrival by visually defining Town Center

Project schedule









What we are studying

• Where are there crosswalks, and where are crosswalks needed?

Are drivers alerted to crossing locations?

 Are there places to sit, shaded areas, shelter?

 Is signage and lighting well-placed and pedestrian scaled?

• Is the speed limit suitable (and obeyed by drivers)?

Are pedestrians safe from moving vehicles?



Examples of Issues





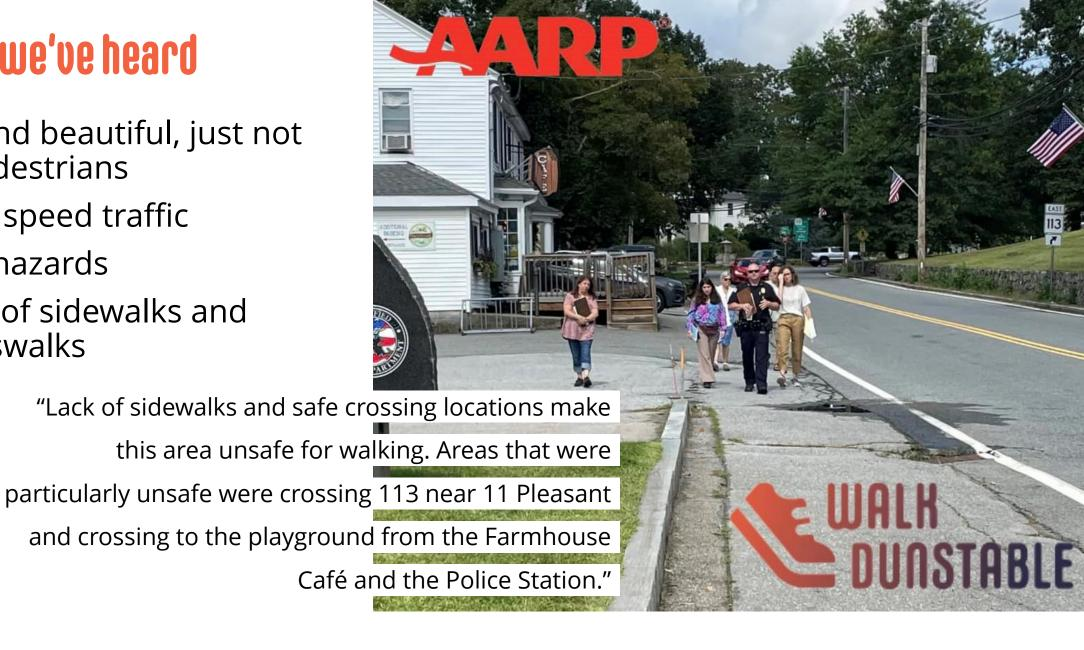
With such a large intersection and no crosswalks or pedestrian beacons, walking here is difficult and dangerous

Children can't safely cross this street to travel between their homes (in a development on the left) and the elementary school (seen on the right).

What we've heard

Safe and beautiful, just not for pedestrians

- High speed traffic
- Trip hazards
- Lack of sidewalks and crosswalks

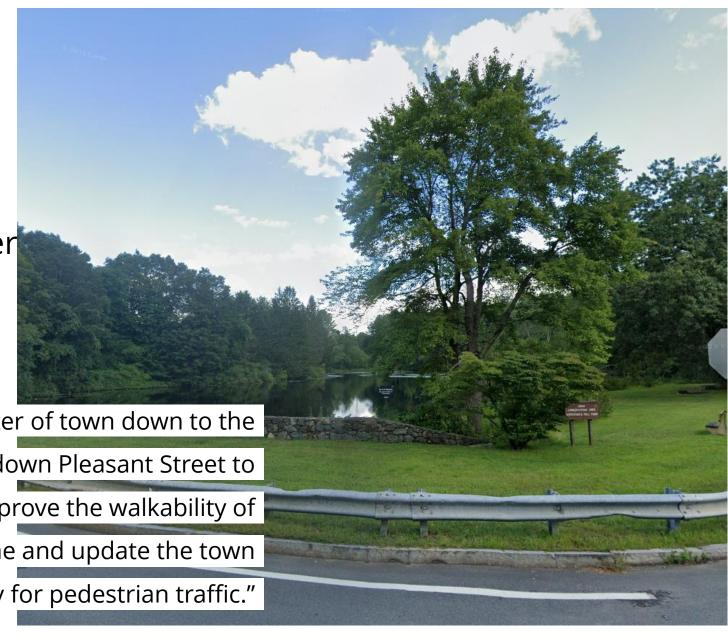


What we've heard

Real opportunities...

- Sense of arrival and place
- Highlight historic Town Center
- Creating walking loop
- Access to recreation areas

"Having sidewalks from the center of town down to the library on Main Street and down Pleasant Street to Pond Street would greatly improve the walkability of the area. It would also define and update the town center as well as improve safety for pedestrian traffic."





- Improve crossing, slow down traffic at Library
- Create sidewalk from Center to Library
- Crossing at Main/Pleasant
- Highlight historic sidewalk, make accessible
- Improve walking for students
- Create sidewalk from Center to Shaw Conservation Area
- Improve seating and access
- Potential for walking loop?

Examples of Solutions



Pedestrian-scaled lighting



Pedestrian island



Flashing traffic signs



Curb extension or bulb-out



Artistic crosswalks

Examples of Solutions









Let's Talk (and/or walk)!



Discussion Questions

1

What is your experience of getting from place to place in the Town Center?

2

What are your biggest challenges to getting around Dunstable Town Center on foot?

3

Which local destinations might you want to be able to access by walking?

4

Are there unofficial "pathways" people use for walking on that could be made into sidewalks?

Wrap-up

